

#### VIEWPOINT LOCATION MAP









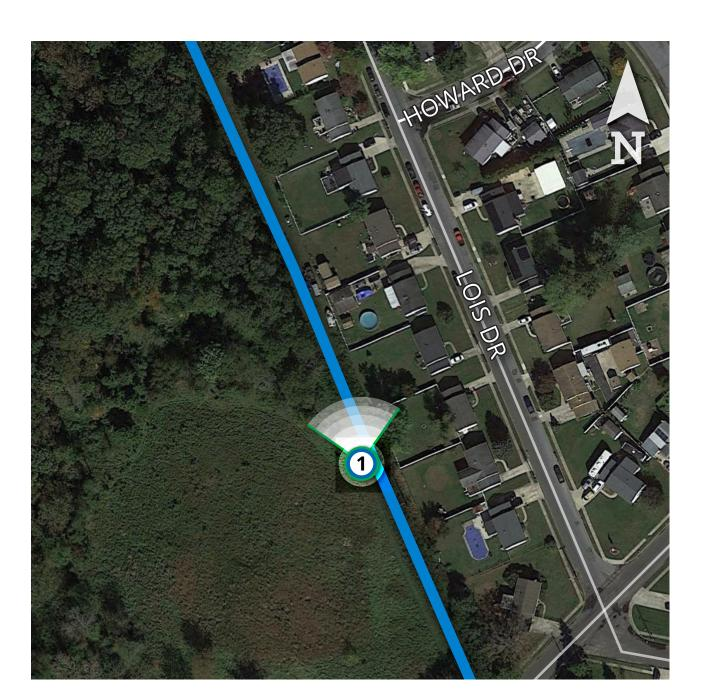


### PHOTO SIMULATION VIEWPOINT 1

DATE: 5/2/2017

TIME: 3:22 PM


DIRECTION: NORTH



1 PHOTO SIMULATION VIEWPOINT

TRANSMISSION LINE TO BE REBUILT





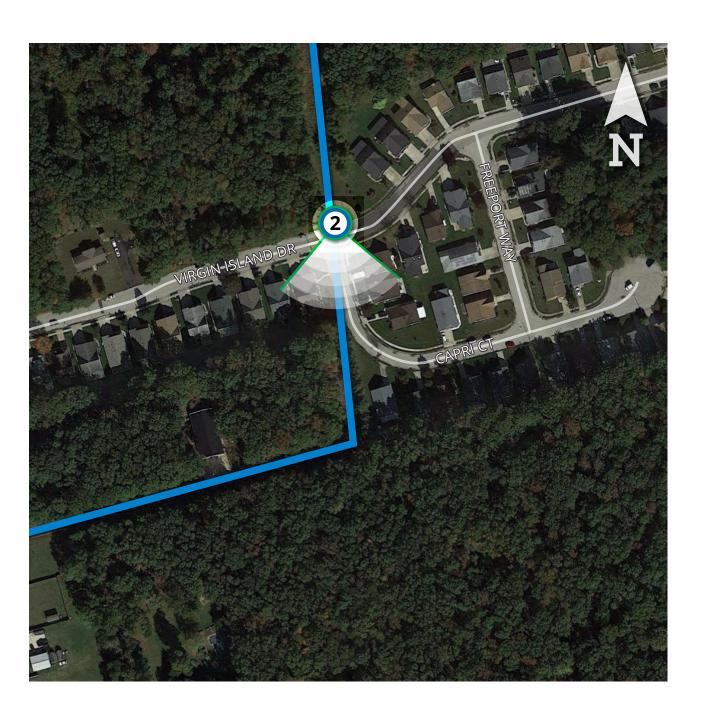


#### PHOTO SIMULATION VIEWPOINT 2

DATE: 5/2/2017

TIME: 4:29 PM

DIRECTION: SOUTH





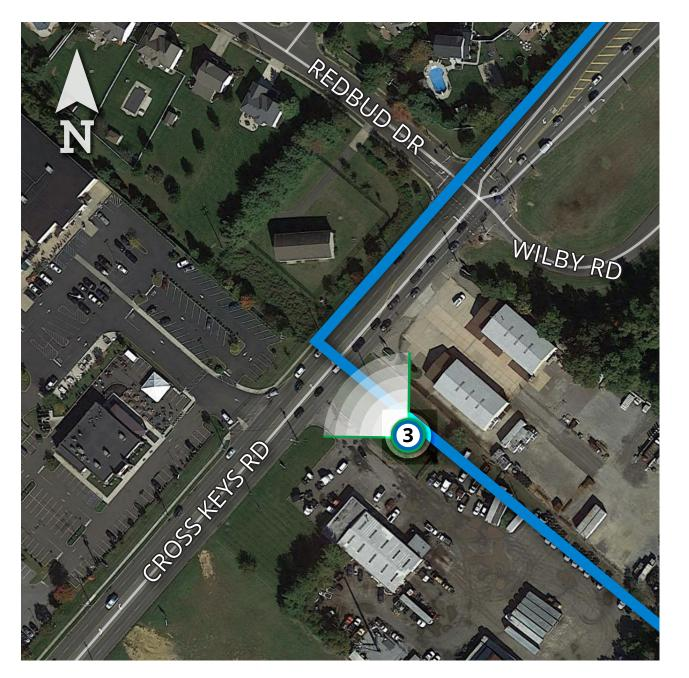


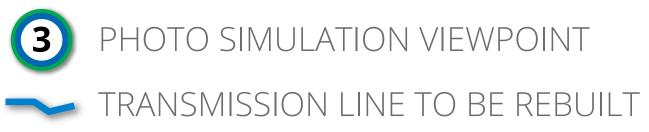




#### PHOTO SIMULATION VIEWPOINT 3


DATE: 5/3/2017 TIME: 10:25 AM
DIRECTION: NORTHWEST











## PHOTO SIMULATION VIEWPOINT 4

DATE: 3/22/2021 TIME: 8:35 AM

DIRECTION: SOUTHWEST

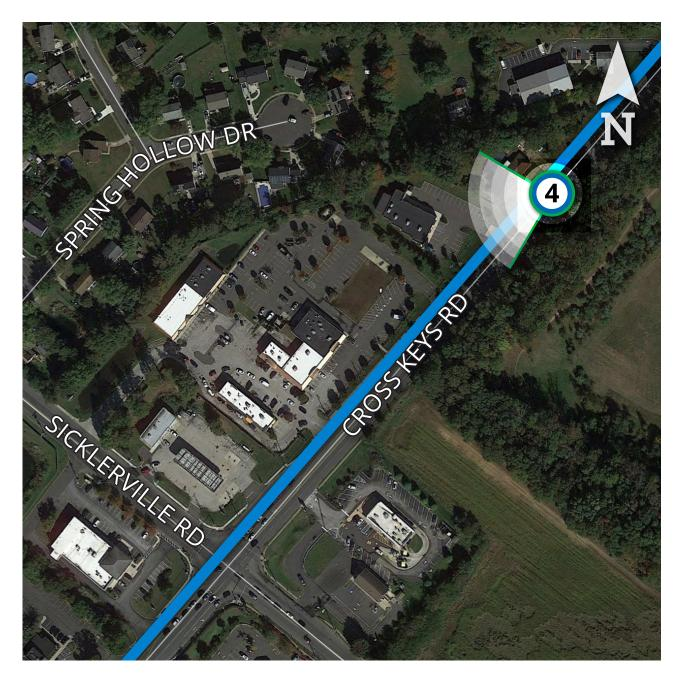


PHOTO SIMULATION VIEWPOINTTRANSMISSION LINE TO BE REBUILT





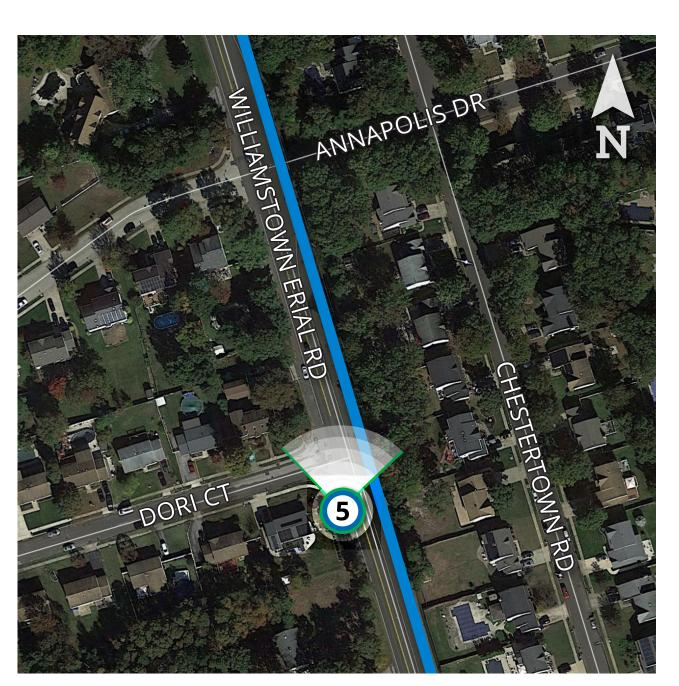


#### PHOTO SIMULATION VIEWPOINT 5

DATE: 3/22/2021

TIME: 9:25 AM

DIRECTION: NORTH



5 PHOTO SIMULATION VIEWPOINTTRANSMISSION LINE TO BE REBUILT

